Schedule 1:

Land Requirement Table Legal Descriptions

Requiring Authority: Hastings District Council

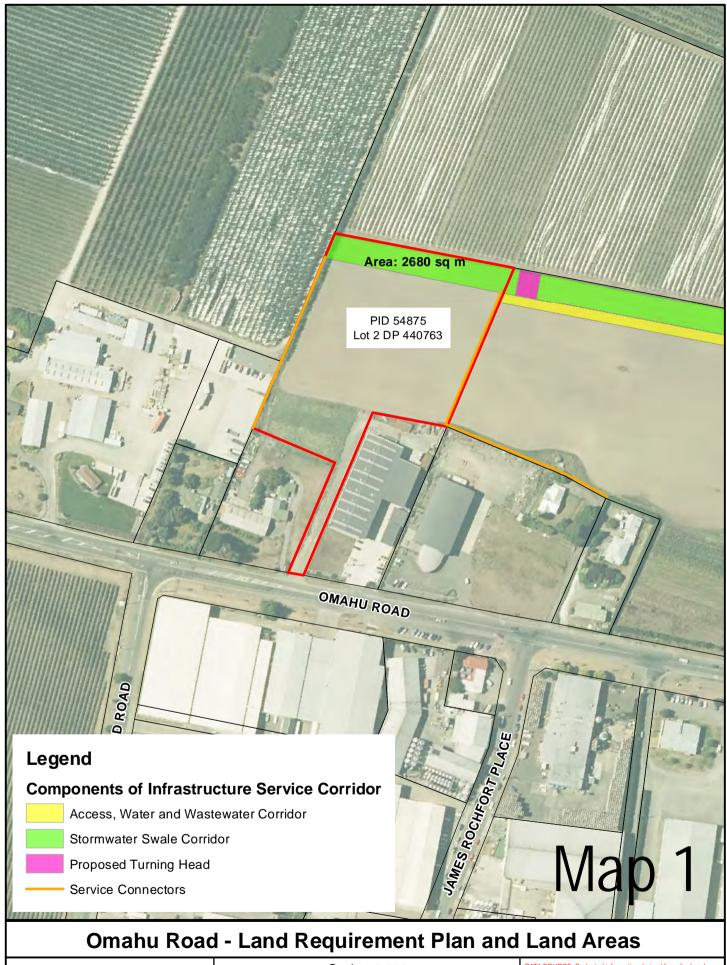
Omahu Road Infrastructure Servicing Corridor (Designation 161)

To service Variation 1 with water, waste water and stormwater disposal

As approved by Council Decision 23rd March 2017

<u>Designation 161 - Requirements for Infrastructure Service Corridor</u>

Property No (PID)	Address	Legal Description	Total Area (m²)	Map No
54875	1393 Omahu Road HASTINGS 4120	Lot 2 DP440763	2680	1
54875	1393 Omahu Road HASTINGS 4120	Lot 2 DP416250	8068	2
54876	1 Twyford Road TWYFORD 4175	Lot 1 DP 2209	4692	3
54958	4 Twyford Road TWYFORD 4175	Lot 1 DP2767	2296	4
54879	55 Twyford Road TWYFORD 4175	Lot 2 DP425145	4011	5
54962	1337 Omahu Road HASTINGS 4120	PT Lot 1 DP 4953	4973	6
54879	55 Twyford Road TWYFORD 4175	Lot 2 DP328509	905	7
54965	1309 Omahu Road HASTINGS 4120	Lot 2 DP 24260	5157	8
100748	18 Jarvis Road TWYFORD 4175	Lot 2 DP 402958	4165	9
101508	Jarvis Road TWYFORD 4175	LOT 2 DP 419221	9208	10
54983	1241 Omahu Road HASTINGS 4120	Lot 3 DP 27351	2412	11
54984	Omahu Road HASTINGS 4120	LOT 2 DP 8336	1148	12
100155	1219 Omahu Road HASTINGS 4120	Lot 2 DP377104	1668	13
54985	1215 Omahu Road HASTINGS 4120	Lot 2 DP22884	3892	14
80025	1189 Omahu Road HASTINGS 4120	LOT 3 DP 22884	191	15
80025	1189 Omahu Road HASTINGS 4120	LOT 2 DP 342661	563	15
59723	15 Raupare Road TWYFORD 4175	LOT 2 DP 22262	1109	16
54986	7 Raupare Road TWYFORD 4175	LOT 1 DP 22262	1973	17
55033	Omahu Road HASTINGS 4120	SEC 1 SO 486816	4577	18





Scale 1:2,500
20 10 0 20 40 60 80
40 60 80

Version: As Amended by Decision

Date: 23 March 2017

DATA SOURCE: Cadastral information derived from the Land information New Zealand's Core Record System (CRS). CROWN COPYRIGHT RESERVED

COPYRIGHT: Copyright in this drawing is owned by the Hastings District Council. Any unauthorised copying or adaptation of the whole or a substantial part of the work in two or three dimensions is an infingement of copyright.





Scale 1:2,500

20 10 0 20 40 60 80

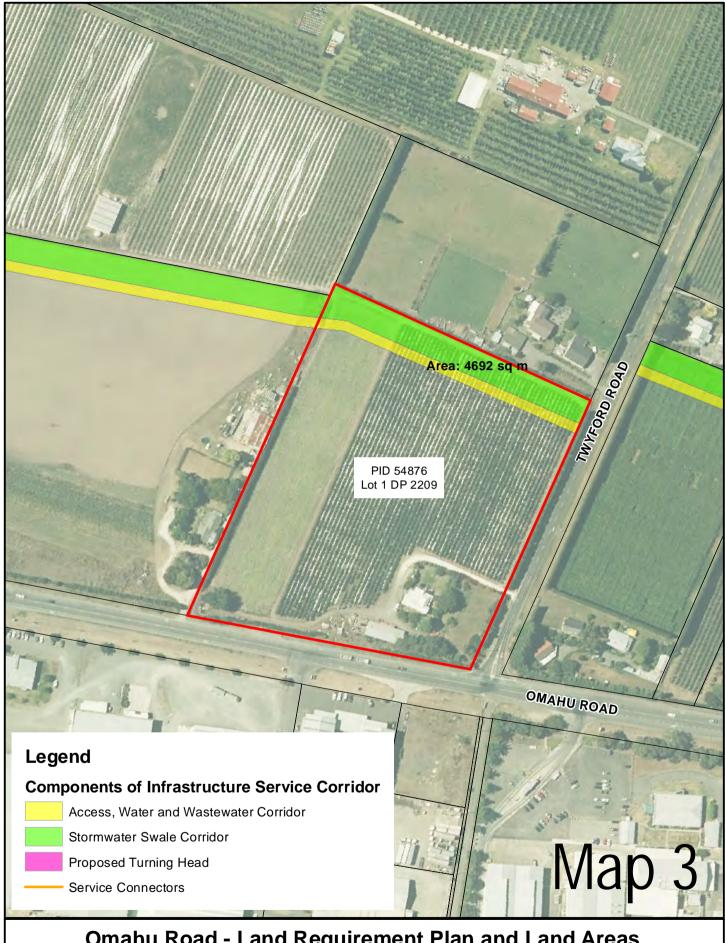
Meter

Version: As Amended by Decision

Date: 23 March 2017

DATA SOURCE: Cadastral information derived from the Land information New Zealand's Core Record System (CRS). CROWN COPYRIGHT RESERVED

COPYRIGHT: Copyright in this drawing is owned by the Hastings District Council. Any unauthorised copying or adaptation of the whole or a substantial part of the work in two or three dimensions is an infiringement of copyright.



Omahu Road - Land Requirement Plan and Land Areas

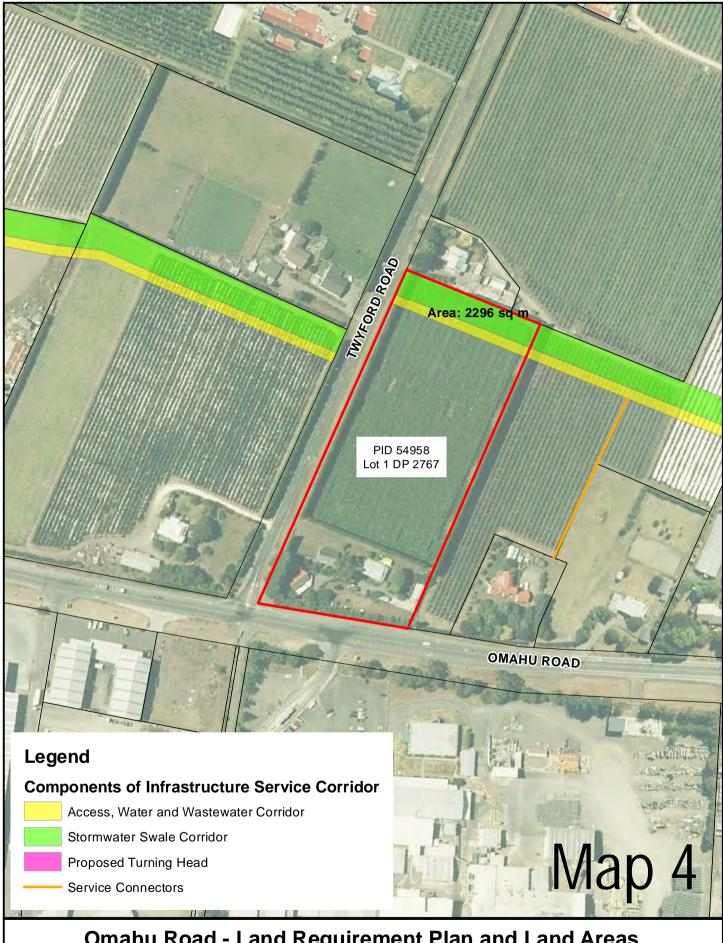


Scale 1:2,500

Version: As Amended by Decision

Date: 23 March 2017

COPYRIGHT: Copyright in this drawing is owned by the Hastings District Council. Any unauthorised copying or adaptation of the whole or a substantial part of the work in two or three dimensions is an infringement of copyright.



Omahu Road - Land Requirement Plan and Land Areas

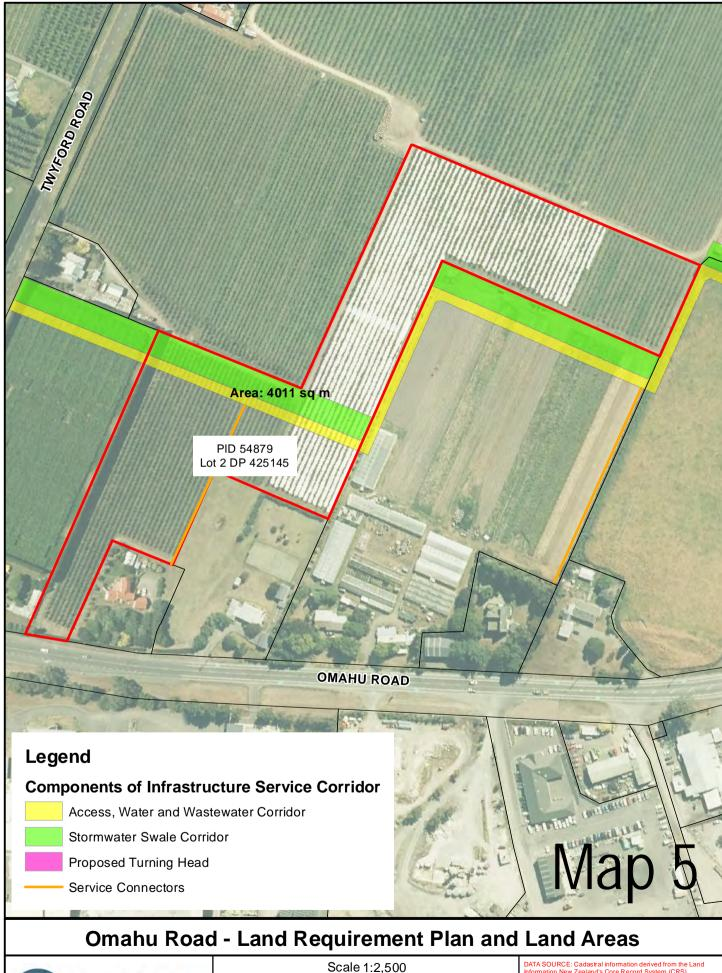


Scale 1:2,500

Version: As Amended by Decision

Date: 23 March 2017

COPYRIGHT: Copyright in this drawing is owned by the Hastings District Council. Any unauthorised copying or adaptation of the whole or a substantial part of the work in two or three dimensions is an infringement of copyright.





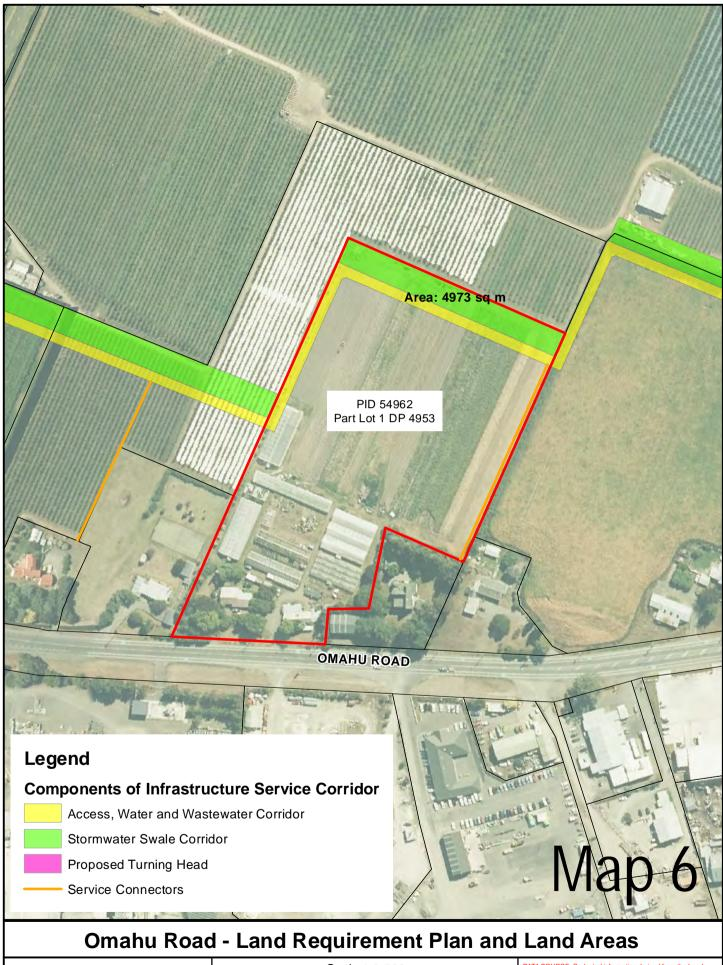
Version: As Amended by Decision

Date: 23 March 2017

Information New Zealand's Core Record System (CRS).

CROWN COPYRIGHT RESERVED

COPYRIGHT: Copyright in this drawing is owned by the Hastings District Council. Any unauthorised copying or adaptation of the whole or a substantial part of the work in two or three dimensions is an infiringement of copyright.





Scale 1:2,500
20 10 0 20 40 60 80
Meters

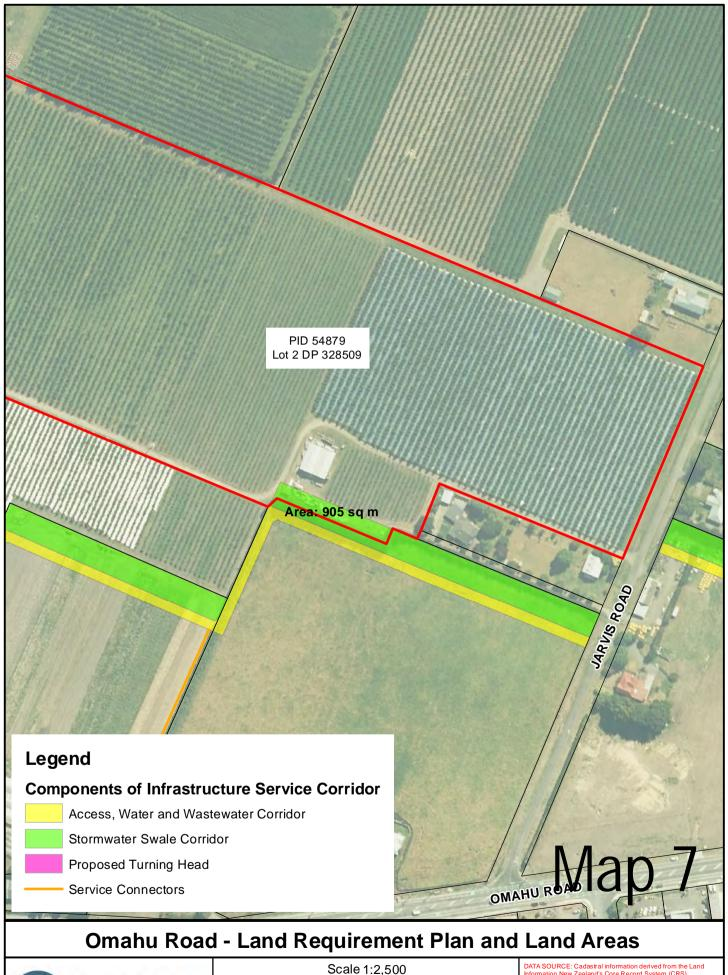
Version: As Amended by Decision

Date: 23 March 2017

Information New Zealand's Core Record System (CRS).

CROWN COPYRIGHT RESERVED

COPYRIGHT: Copyright in this drawing is owned by the Hastings District Council. Any unauthorised copying or adaptation of the whole or a substantial part of the work in two or three dimensions is an infringement of copyright.



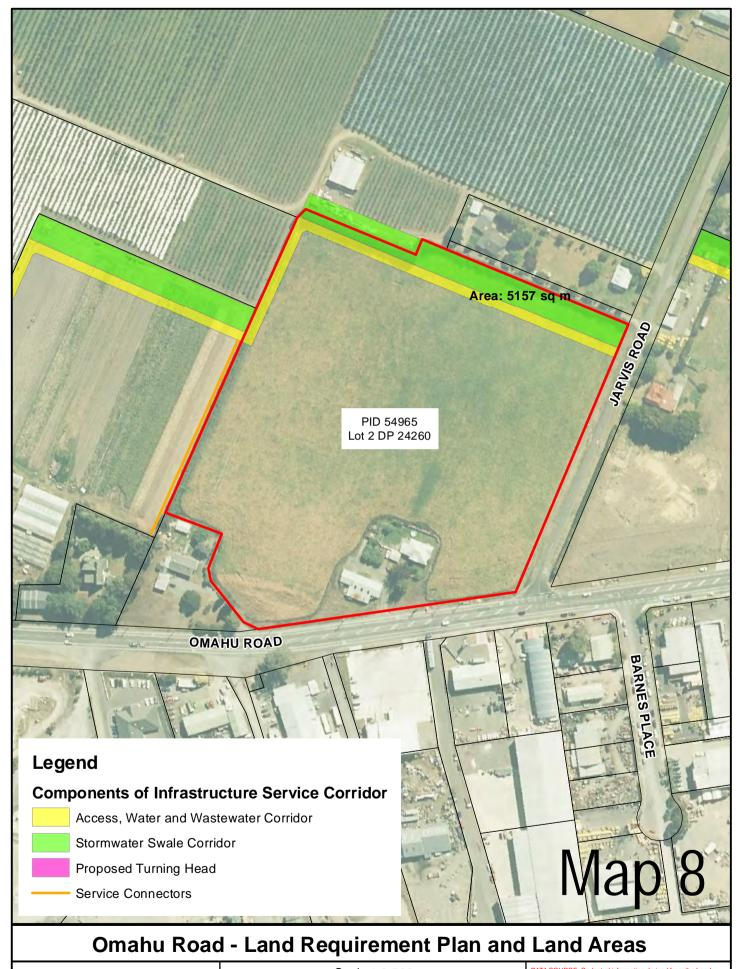


Version: As Amended by Decision

Date: 23 March 2017

DATA SOURCE: Cadastral information derived from the Land nformation New Zealand's Core Record System (CRS). CROWN COPYRIGHT RESERVED

COPYRIGHT: Copyright in this drawing is owned by the Hastings District Council. Any unauthorised copying or adaptation of the whole or a substantial part of the work in two or three dimensions is an infringement of copyright.





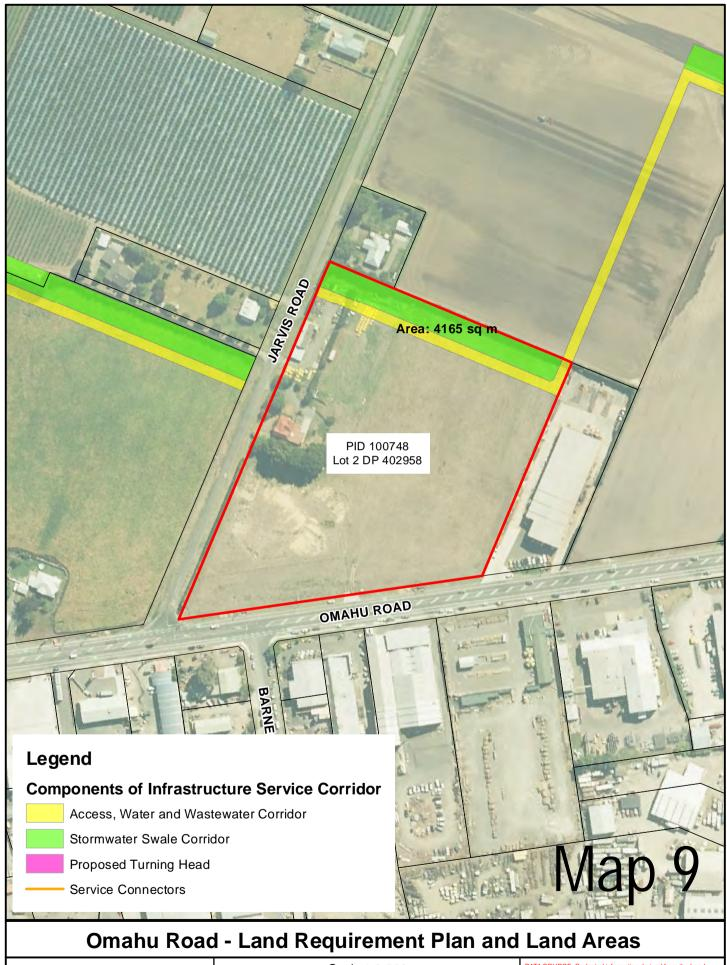
Scale 1:2,500
20 10 0 20 40 60 80
Meters

Version: As Amended by Decision

Date: 23 March 2017

DATA SOURCE: Cadastral information derived from the Land information New Zealand's Core Record System (CRS). CROWN COPYRIGHT RESERVED

COPYRIGHT: Copyright in this drawing is owned by the Hastings District Council. Any unauthorised copying or adaptation of the whole or a substantial part of the work in two or three dimensions is an infringement of copyright.





Scale 1:2,500

20 10 0 20 40 60 80

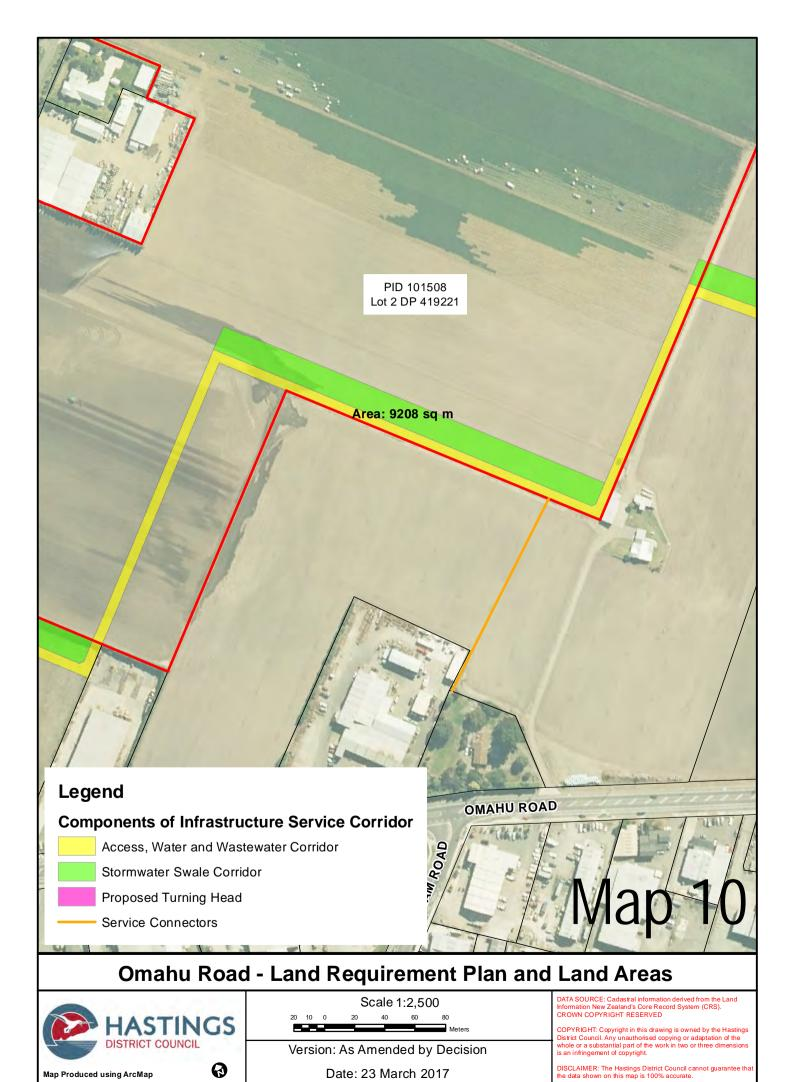
Meter

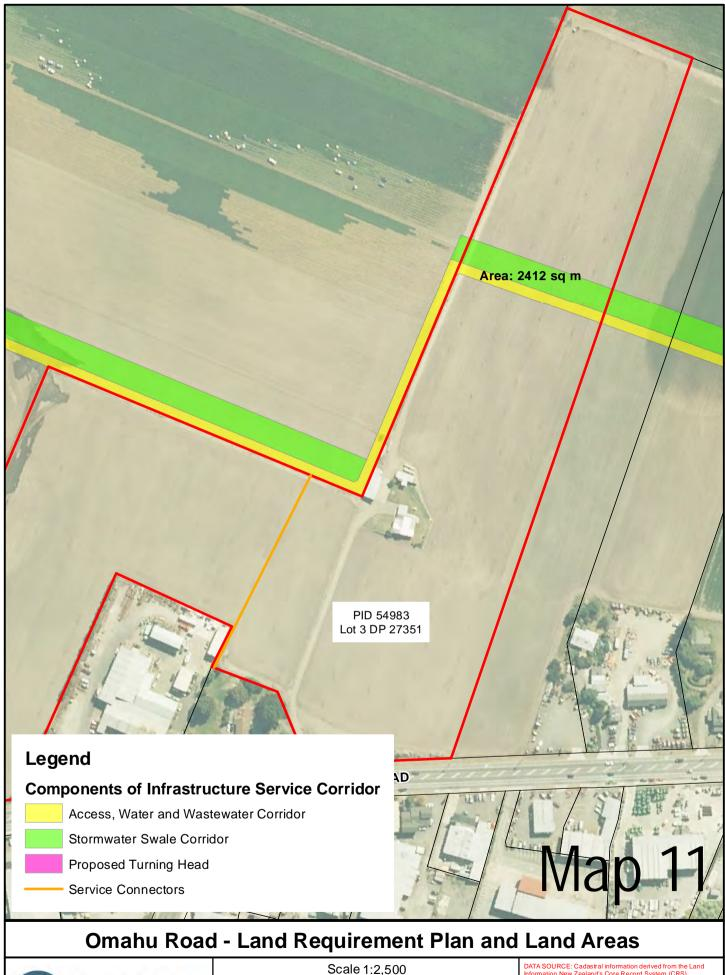
Version: As Amended by Decision

Date: 23 March 2017

DATA SOURCE: Cadastral information derived from the Land nformation New Zealand's Core Record System (CRS). CROWN COPYRIGHT RESERVED

COPYRIGHT: Copyright in this drawing is owned by the Hastings District Council. Any unauthorised copying or adaptation of the whole or a substantial part of the work in two or three dimensions is an infringement of copyright.





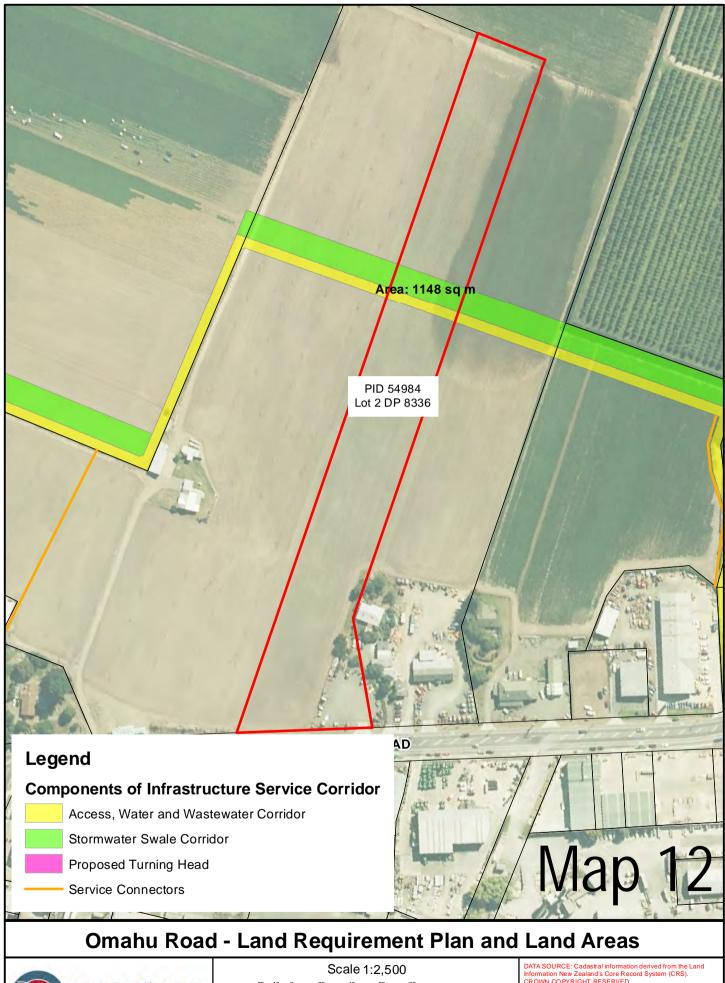


Version: As Amended by Decision

Date: 23 March 2017

DATA SOURCE: Cadastral information derived from the Land information New Zealand's Core Record System (CRS). ROWN COPYRIGHT RESERVED

COPYRIGHT: Copyright in this drawing is owned by the Hastings District Council. Any unauthorised copying or adaptation of the whole or a substantial part of the work in two or three dimensions is an infringement of copyright.

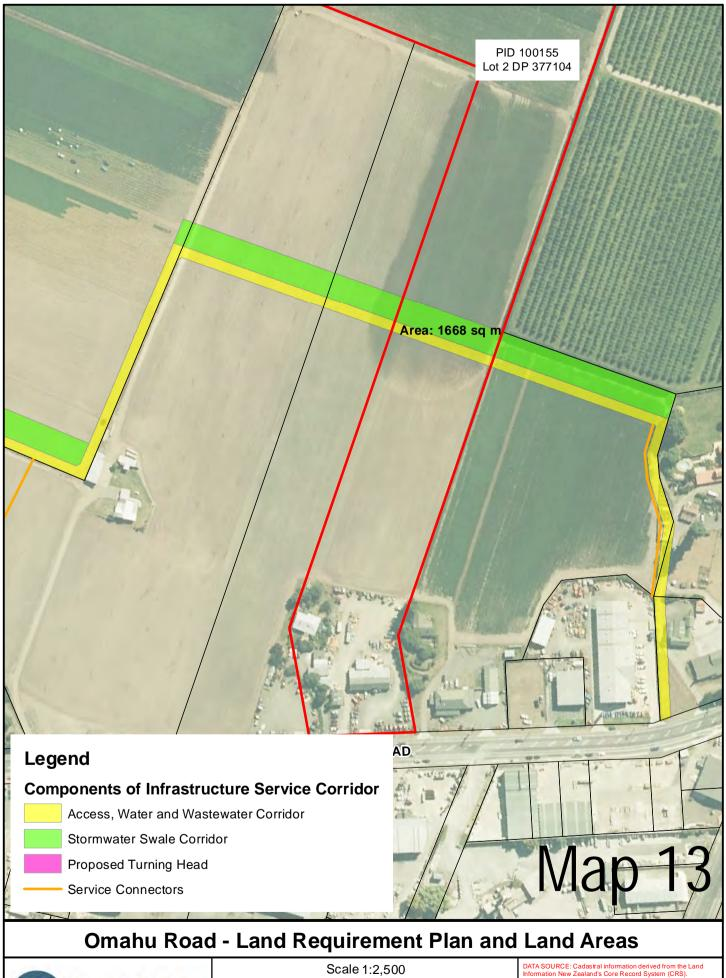




Version: As Amended by Decision

Date: 23 March 2017

COPYRIGHT: Copyright in this drawing is owned by the Hastings District Council. Any unauthorised copying or adaptation of the whole or a substantial part of the work in two or three dimensions is an infringement of copyright.

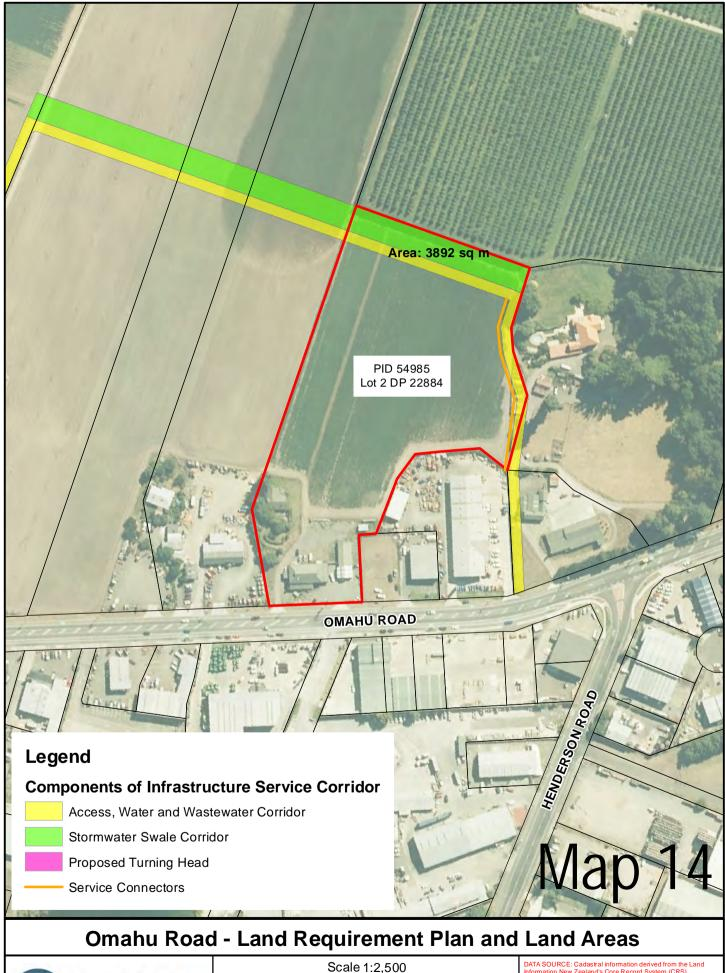




Version: As Amended by Decision

Date: 23 March 2017

COPYRIGHT: Copyright in this drawing is owned by the Hastings District Council. Any unauthorised copying or adaptation of the whole or a substantial part of the work in two or three dimensions is an infringement of copyright.





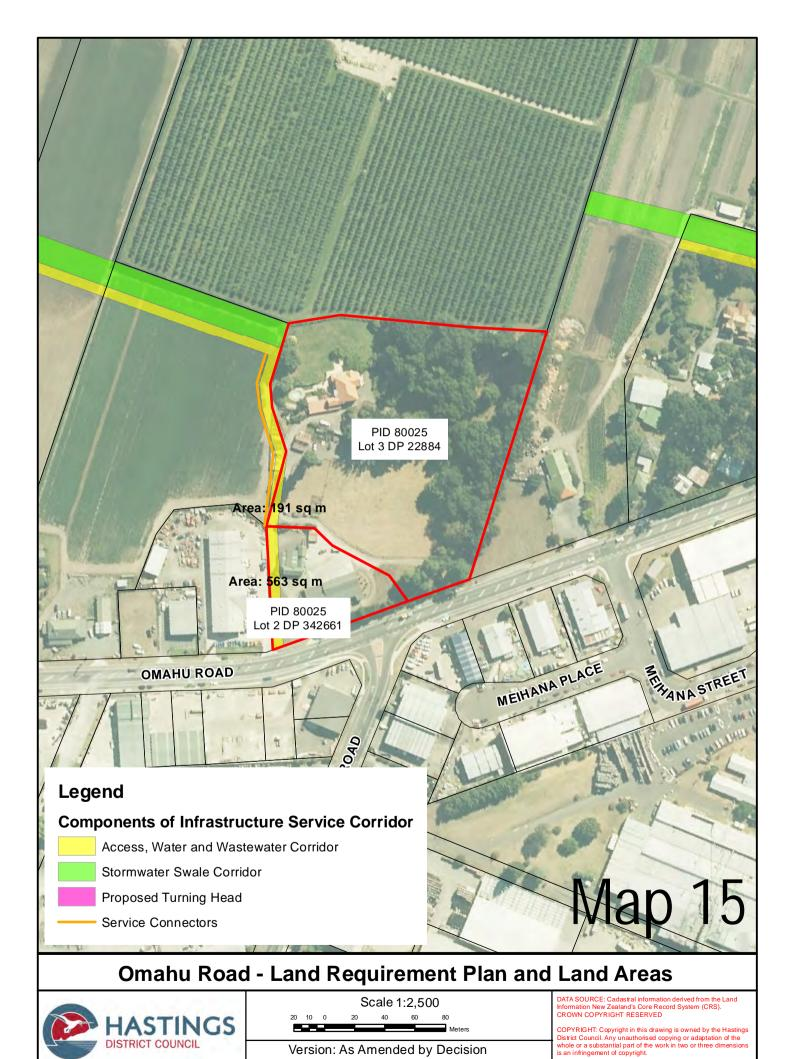
Version: As Amended by Decision

Date: 23 March 2017

Information New Zealand's Core Record System (CRS).

CROWN COPYRIGHT RESERVED

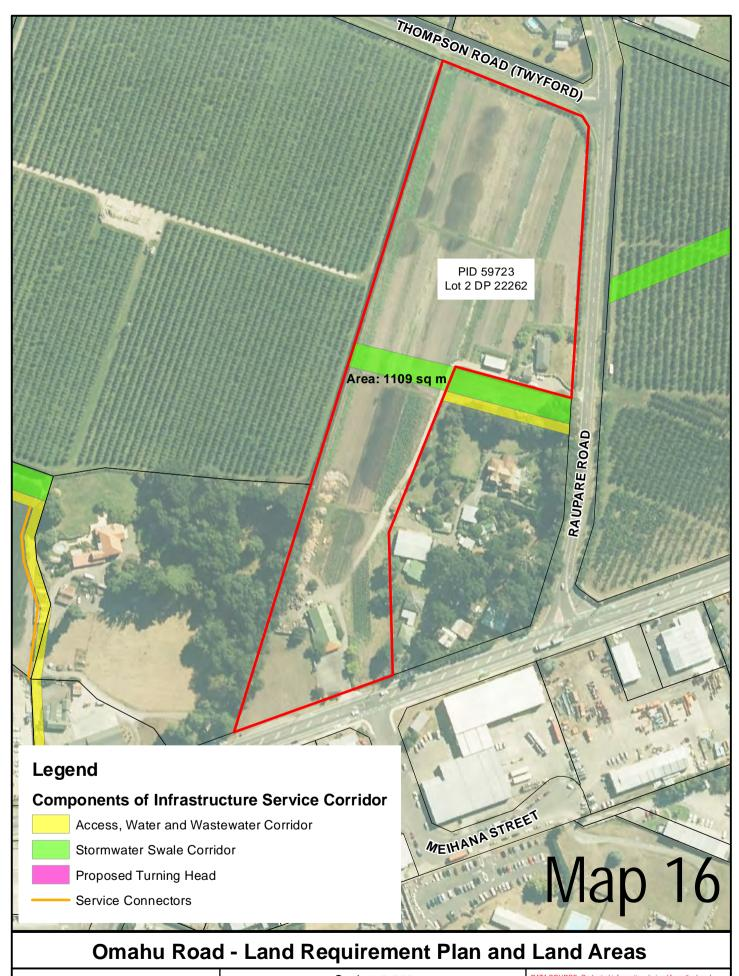
COPYRIGHT: Copyright in this drawing is owned by the Hastings District Council. Any unauthorised copying or adaptation of the whole or a substantial part of the work in two or three dimensions is an infiringement of copyright.



Date: 23 March 2017

0

Map Produced using ArcMap





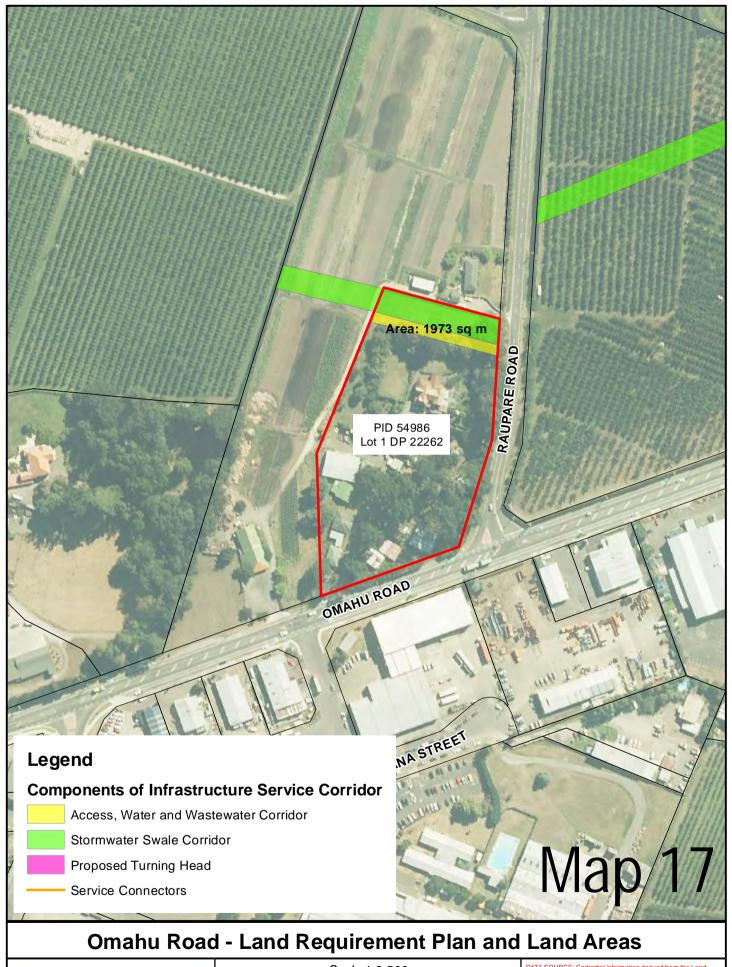


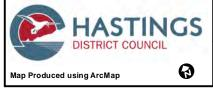
Version: As Amended by Decision

Date: 23 March 2017

DATA SOURCE: Cadastral information derived from the Land information New Zealand's Core Record System (CRS). ROWN COPYRIGHT RESERVED

COPYRIGHT: Copyright in this drawing is owned by the Hastings District Council. Any unauthorised copying or adaptation of the whole or a substantial part of the work in two or three dimensions is an infringement of copyright.





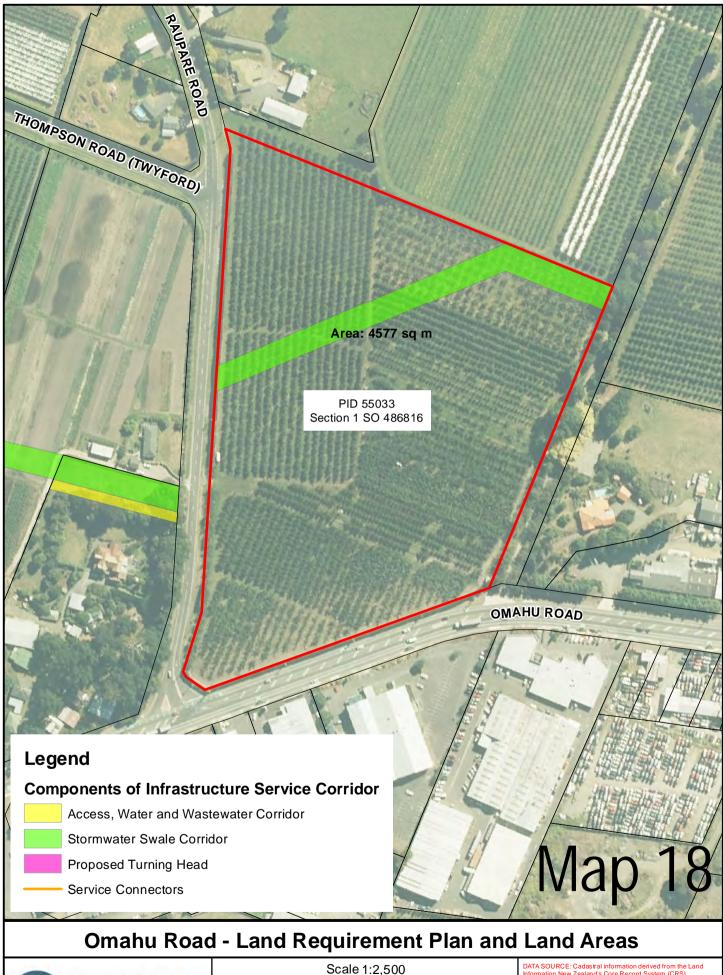
Scale 1:2,500
20 10 0 20 40 60 80
Meters

Version: As Amended by Decision

Date: 23 March 2017

Information New Zealand's Core Record System (CRS).
CROWN COPYRIGHT RESERVED

COPYRIGHT: Copyright in this drawing is owned by the Hastings District Council. Any unauthorised copying or adaptation of the whole or a substantial part of the work in two or three dimensions is an infringement of copyright.





Version: As Amended by Decision

Date: 23 March 2017

DATA SOURCE: Cadastral information derived from the Land information New Zealand's Core Record System (CRS). CROWN COPYRIGHT RESERVED

COPYRIGHT: Copyright in this drawing is owned by the Hastings District Council. Any unauthorised copying or adaptation of the whole or a substantial part of the work in two or three dimensions is an infringement of copyright.